BORSSELE WIND PARK CABLE

METOCEAN STUDY

To connect Borssele Wind Park to the shore power grid four AC export cables will be laid through the Western Scheldt estuary and landfall just east of Borssele. Svašek Hydraulics has conducted a metocean study for several points along the cable to determine downtime during cable installation.

Along the cable route wind, wave, current and water level conditions were determined for a period of 10 years.

The wind time series have been generated by means of interpolation of measured wind data in locations Vlissingen, Vlakte van de Raan, Hoofdplaat and Oosterschelde 4.

The water levels and current velocities for the output locations have been determined with the model FINEL. The model covers the entire continental shelf and is forced with tidal components and historical fields of pressure fluctuations and wind shear. The model is validated with local water level measurements at Vlakte van Westkapelle de Raan, and Vlissingen and flow velocity

measurements at Bol van Heist and de Wandelaar. The highest water level in the time series correspond very well with the 1/10 year water level as determined by Rijkswaterstaat.

Wave conditions in the output locations are computed with a local SWAN model that is forced with wave conditions Europlatform (northern boundary) Westhinder and (southern boundary) and spatially varying fields based wind on local measurement stations. The wave model has been validated at measurement station Vlakte van de Raan and Wielingen.

CLIENT TenneT

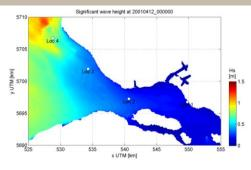
LOCATION Netherlands

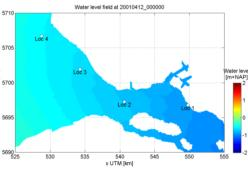
DATE

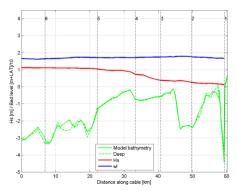
2015-2016

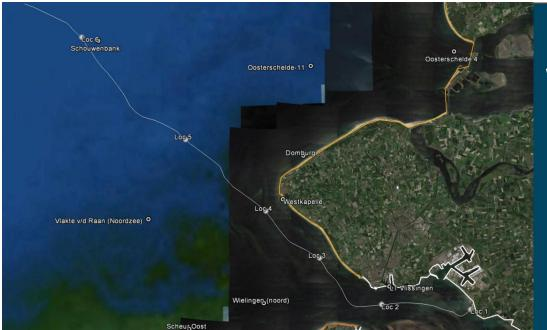
SERVICES

Metocean study
Current modelling (FINEL)
Wave modelling (SWAN)











Svašek Hydraulics Schiehaven 13G 3024 EC Rotterdam the Netherlands

Phone: +31 10 467 13 61 Internet: www.svasek.com E-mail: info@svasek.com